WEF nexus La Plata River Basin



interdisciplinary global development centre



UNIVERSITY

www.york.ac.uk/igdc @York_IGDC

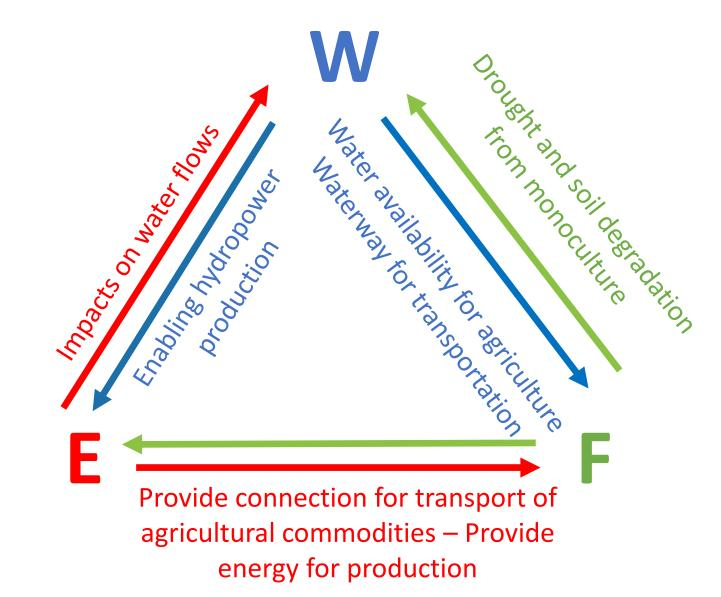


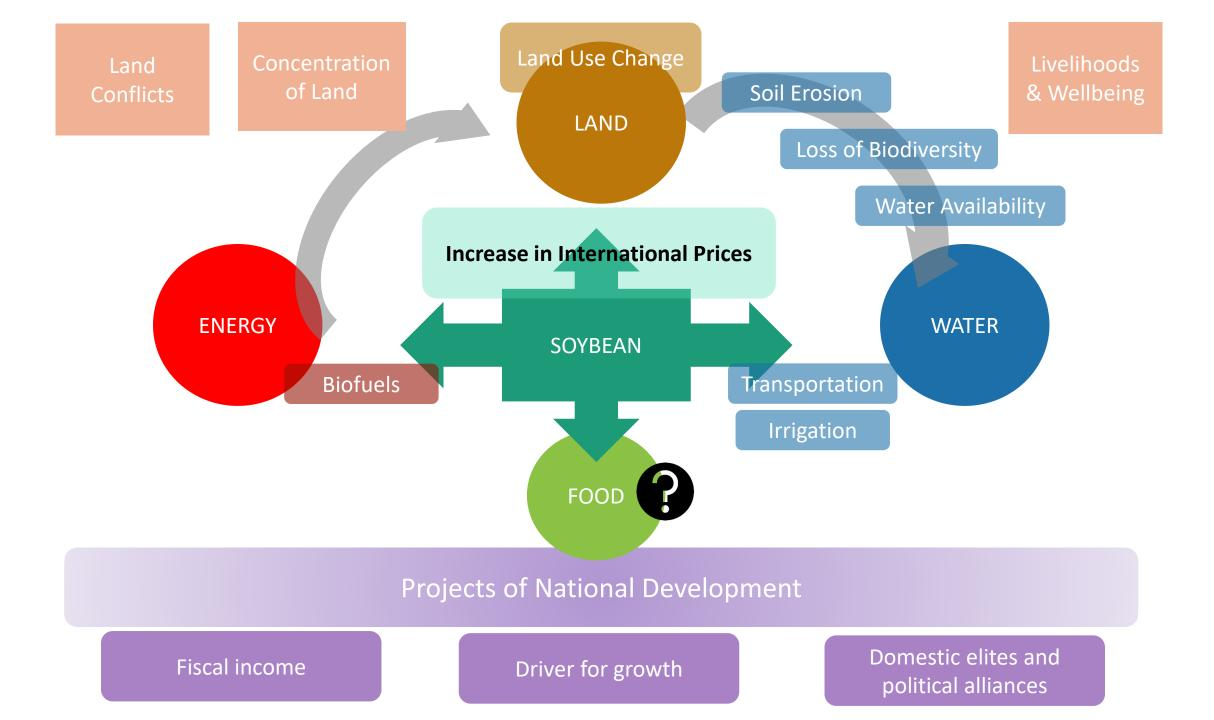
La Plata River Basin

- Extends over 3,200,000 km²
- Situated in:
 - Brazil (46%) Argentina (30%)
 - Paraguay (13%
 - Bolivia (7%)
 - Uruguay (5%)
- Includes basins of River Paraná, River Paraguay, River Uruguay, River La Plata
- Contains several important ecosystems:
 - Pantanal
 - Chaco
 - Pampa's plains
 - Cerrado
 - Atlantic Forest (Mata Atlantica)
 - Delta del Paraná

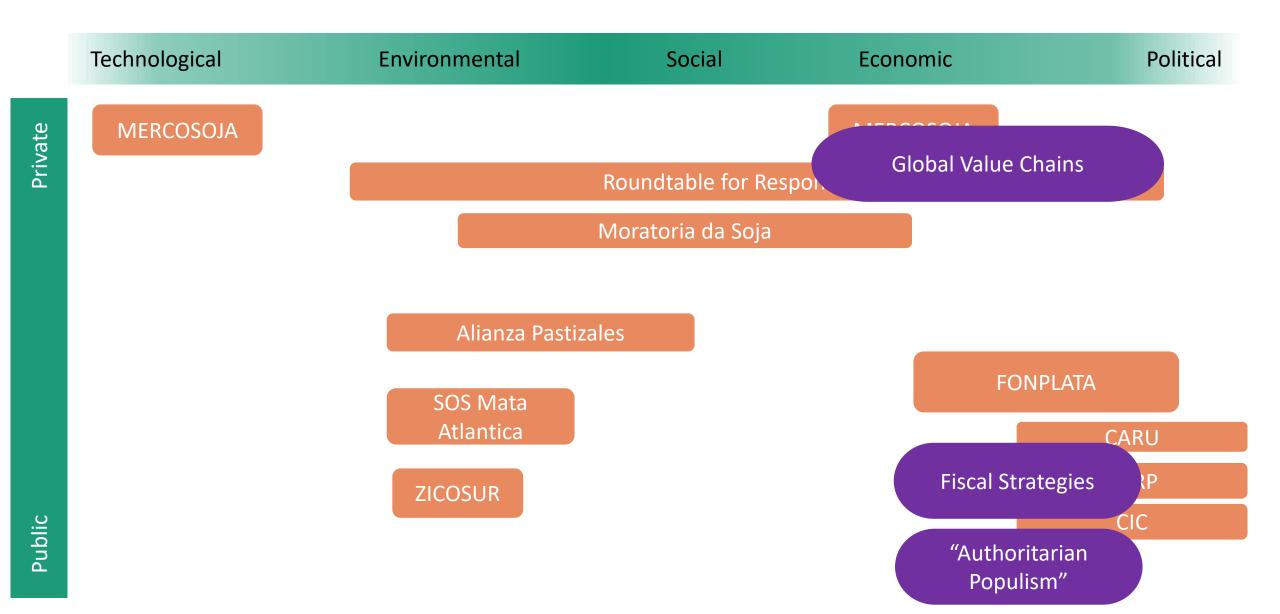


Water – Energy – Food nexus





Governing the 'soybean' nexus



Conclusions & Future Research Questions

- Existing gap in analysis of La Plata River Basin, particularly from a WEF nexus perspective
- Governance mechanisms: multiplicity and overlap of governance institutions and processes.
- Soybean is a central issue in the political economy of the region and a key element to understand WEF interconnections

How have dynamics of the global political economy affected the basin? How has the commodity boom transformed the nexus?

What is the role of the market in constituting the nexus? Are we in the age of the Anthropocene or the Capitalocene?

What are the national determinants for the dynamics of the nexus? Or, how does the nexus impact national economies?

What are the 'developmental threats' in the La Plata River Basin WEF nexus?

Thank you

Maria-Eugenia.Giraudo@York.ac.uk

Please stay in touch by signing up to our newsletter and following us on Twitter



